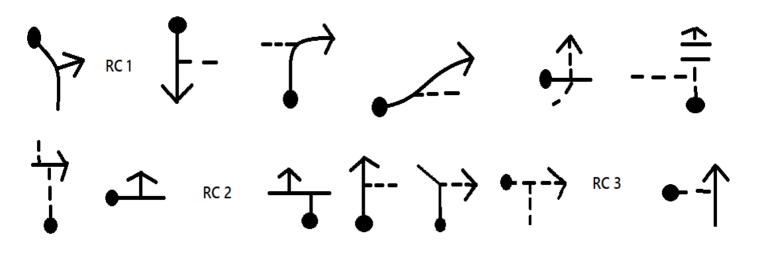
JUNE 2023 TABLE TOP

<u>MTC 1 – STC 2 C.A.R</u>

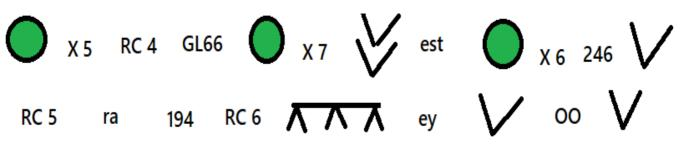
Start at Telephone 715 631 C.A.R Through roads only.



- RC 1 Name of Hall
- RC 2 Name of A Road you cross
- RC 3 What kind of Berry?

STC 2 @ 7555 660

STC 2 – STC3s C.A.R



STC 3s - 818 642

RC 4 – What fort?

RC 5 – Whos signal station

RC 6 – What GL before power line?

STC 3s - STC4 C.A.R

Go via

WSW 832 645 NNE E 831 650 N N 836 658 S S 8455 662 N SW 858 676 NNE WSW 876 6735 N

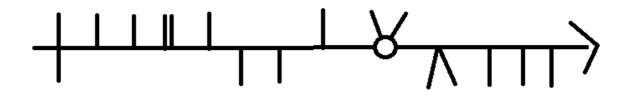
STC 4 @ 876 676

RC 7 SH at Crossroads RC 8 Name of place at junction after crossroads RC 9 Name of cottage on white RC 10 Name at Junction with B Road

STC 4 to STC 5 CRO

Proceed quietly to 893 689 dep N

<u>STC 5 – STC 6s C.R.O</u>



RC 11 Name of place on first slight right

RC 12 Map feature yo upass through after turning off B Road

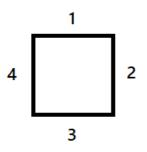
RC 13 How many red diamonds do you go through when on the B Road

RC 14 Two map features as you turn off A Road

STC 6s @ 9215 732

<u>STC 6s – STC 7 C.R.O</u>

Exit the map square in the numbers given



4 (RC15) 4 1 1 4 11 3 4 (RC16) 3 4 1 4

STC 7 @ 864 769

RC 15 Name of village you pass through between 4 4 RC 16 What colour hill farm RC 17 Last property before STC 7

<u>STC 7 – STC 8</u> Proceed quietly to STC 8 @ 845 7775

<u>STC 8 – STC 9 C.A.R</u>

78 84 83 79 79 78 82 81 80 77 79 78 76 77 76 75 75 74 74 73 73 72 71 70 69

STC 9 @ 7225 688

RC18 Before grid line 83, what is the last dwelling on the right? RC 19 Who's bower at 77 RC 20 Grindon what? Between 74 + 73 RC 21 SH between 71 70

<u>STC 9 – STC 10s</u>

RC1 218 217 176 186 215 294 278

STC 10s @ 753 668

RC 22 What do pass over the course of? RC 23 What's on the wall? RC 24 What letter in the blue box at the B Road?