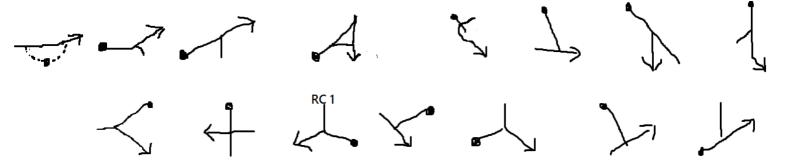
May table top rally

Start in lay-by at 955.5 638

MTC 1 – STC 2 C.R.O



STC 2 @ 008 617

RC 1: Name of property at junction

RC2: First property on right between GL 98 99

ST2 – NTC 3 C.R.O (Quiet in riding mill)

Proceed via shortest route to NTC at 023 601

RC 3: Name of both A roads that you use

NTC 3 – STC 4 C.R.O

03 60 03 59 03 58 03 03 57 57 04 05 57 56 05 05 06 55 06 05

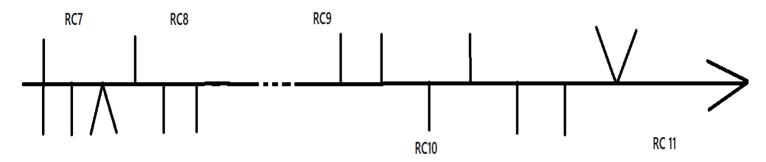
STC 4 @ 042 544.5

RC 4 : SH between 58+03

RC 5: Name of farm between 04 and 05

RC 6: SH between 06 and 05

STC 4 – STC 5s CRO apart from when dotted line



STC 5s at 065 511

RC 7: Colour of road you are on when first passing GL 55

RC 8: Name of building

RC 9: Name of building at end of white

RC 10: Name of B Road

RC 11: Next SH after crossroads

STC 5s to STC 6 C.A.R

51 06 50 49 06 48 06 47 05 46 04 396 03 46 47 48 02 01 01 01 256 297 316 48 47 407 46 441 45 476 471 00 44 466 44 (499 under green dot) 99 98 45 482 97 46 418 424 47 436 48 96 49 96

STC6 at 967.5 498 C.A.R

RC 12: Name of farm before first white you use

RC 13: Name of reservior you pass

RC 14: SH on hill between 47 and 48

RC 15: SH as you join the B road

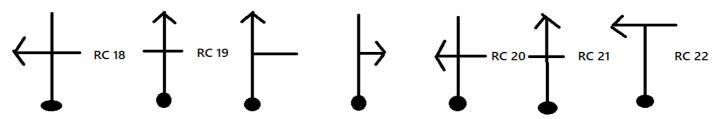
RC 16: SH before expired monks

RC 17: Name of farm you pass through on both sides before ST6

STC 6 – NTC 7:

Follow shortest route to NTC 7 at 974 567

NTC 7 - STC 8s C.R.O



RC 18: What colour house?

RC 19: Whos field RC 20: Syke?

RC 21: Map feature before PH RC 22: What colour house

STC 8s 9315 619

STC 8s to STC 9 C.A.R

Blackspot 100mR 843 633

SSW 9325 6235 W ESE 8905 6225 NE SW 904 6395 W ESE 8865 638 WSW ENE 851 6315 WSW S 8355 6265 ENE WNW 859 6455 ESE

STC 9 at 8865 6375

RC 23: Last SH before junction with B Road

RC 24: What gate?

RC 25: What property are you avoiding?

RC 26: Last SH before A69 RC 27: What hall before STC 9?

RC 28: First property on left after SH187 What is it's name?

Rally finished. Hand in your time card, route checks and head to the bar!